





Early investigations

Important discoveries



The first record of the archaeological remains in Bohinj from 1820

Middle Stone Age

The earliest traces of human presence in Bohinj

In the Middle Stone Age, sometime in the 8th or 7th millennium BC, man sought refuge in the cave of Jama za skalami near Planina v Lazu, lit a fire there and left behind two stone flakes.



In 1907 and 1936–1939, archaeologist Walter Schmid excavated several archaeological sites in Bohinj.



Settlement or other archaeological site



Settlement or other archaeological site

Stone artefacts and flakes from Poljanica on Lepa Komna (22nd century BC) and a rim fragment of a ceramic vessel from Kal on Zadnji Vogel (16th-13th century BC)

Bronze Age

Sites along the paths leading across mountain passes

During the Bronze Age, people visited alpine areas to hunt, exploit raw materials and travel across the mountain passes to the southwest. The site of Poljanica on the plateau of Lepa Komna revealed traces of human presence dating to the 22nd century BC, of individuals who made stone tools beside a fireplace: they also used ceramic vessels of which numerous sherds survive. At Kal on Zadnji Vogel, traces of human activities date between the 16th and the 13th century BC.



Iron Age

The first permanent settlements in Bohinj

Attracted by its rich deposits of iron ore, Bohinj was settled in the second half or the late 7th century by people who came from the area of Posočje to the south. It became the economic hinterland of the Iron Age community of Posočje and the source of its prosperity.

People lived in settlements constructed on elevated locations in the two valleys of the Bohini area. Soodnia dolina and Zgornja dolina. They buried their dead in cemeteries at the feet of these peaks. Towards the end of the Iron Age, in the 1st century BC, ironworking flourished in Bohini, centred at Dunaj near Jereka. Bohini then formed part of the Norican Kingdom and was, as such, included into the wide trading network with the renowned Norican iron. The Romans annexed the Norican Kingdom around 16 or 15 BC.



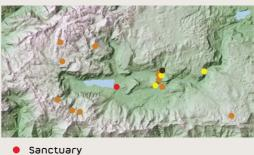








Settlement Cemetery, grave



• Cemetery Hoard find

Select offerings from the Romanperiod sanctuary at the lake, 1st-4th century

Blacksmithing tools (drift punch and forging die), as well as semi-finished and finished nails from Dunaj near Jereka, 1st century BC and 1st century AD

Disused or damaged items were being recycled at Dunaj near Jereka by previously being cut up into smaller pieces (1st century BC and 1st century AD).

Hoard of bronze jewellery, Mali spodmol near Ajdovska luknja, late 4th or early 5th century

Hoard of coins, buried probably in 401, Spodmol above Kocjančičev travnik

Select finds from Early Iron Age graves in Bitnje, Lepence and Jereka, 6th-4th century BC (replicas, originals kept in the National Museum of Slovenia)

A mattock, pieces of pig iron, roughly


shaped pieces of pig iron and amorphous pieces of bronze and lead reveal that iron processing and nonferrous metal processing took place at Dunaj near Jereka in the 1st century BC and the 1st century AD.

Roman period

Bohinj, a remote and poorly Romanised area

The Roman rule did not bring about significant changes in Bohinj, neither in the population nor in the way of life. We have as yet no positively identified remains of settlements, but we know that one must have existed in the vicinity of Jereka, as suggested by a small cemetery. Burial took place there from the 1st to the 3rd century. A sanctuary of an unknown divinity stood at Lake Bohini, on the spot where the church of St. John the Baptist stands today.

In the turbulent times of the Late Roman period (4th and first half of the 5th century), people occasionally sought refuge in the hills, on elevations already inhabited in the Iron Age. One such elevation was Ajdovski gradec, where they constructed fortification walls of stone. The turbulent times are mirrored in hoards: in fear for their valuables, people would hide them in caves and under rocks, but some could later not retrieve them.



Settlement or other archaeological site

Inscribed tombstone, the only Roman inscription stone known from Bohini, 2nd or 3rd century (replica, original kept in the National Museum of Slovenia)

The pair of silver earrings with incised vegetal decoration, possibly representing a palm tree, was found in a grave of the cemetery at Žale (kept in the National Museum of Slovenia). It dates to the 10th or the early 11th century



With those who cling still to this false belief, He's fled to Bohinj in Bistrica's Vale, To seek the fort built on a greying crag.

The ruins you may observe until this day, The Heathens' Fort its name, you see in it The last redoubt of fleeing Črtomir.

Early Middle Ages

The settlement of Slavs in Bohinj

In the early medieval period (from the 7th to the first half of the 11th century), Bohinj and the area of the presentday Slovenia in general was sparsely populated. The Slavs inhabited the valley of Zgornja dolina in the 8th century, as proven by two cemeteries investigated at Srednja vas (Podonjice, Žale), where burial took place at least from the late 8th century onwards. The main Slavic settlement must have existed here. A church presumably stood at Srednja vas prior to the mid-11th century. In the 8th and early 9th centuries, Bohinj was part of the Slavic Carniola, which is mentioned in literary sources and was presumably a principality.









Settlement or other archaeological site Cemeterv

Select finds from the graves of the

late 8th-early 11th century (replicas,

A child was buried with a bronze

brooch bearing a Christian motif, the image of a four-legged animal,

possibly a panther, that symbolises

Christ. The motif is made using the

was very popular in the 10th and 11th

This bronze strap end of Avar origin, dating to the second half of the 8th

century, was found at Dunaj near Jereka (kept in the National Museum of Slovenia). It is probably part of a booty from the time of the wars between

the Franks and the Avars that took

place at the transition from the 8th to

centuries. The brooch has since been lost, but we have its drawing made in

technique of enamelling, which

the early 20th century.

the 9th century.

of Slovenia)

Slavic cemetery at Žale in Srednja vas,

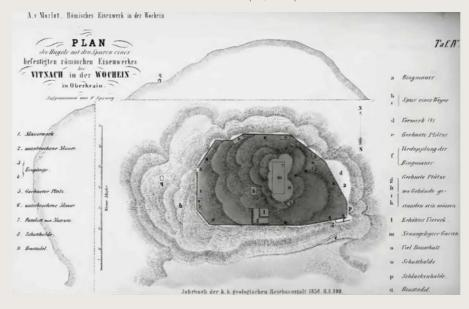
originals kept in the National Museum

Ajdovski gradec (centre), view from the east

Ajdovski gradec

The most prominent archaeological spot in Bohinj


The hill is naturally protected and strategically sited. In the Early Iron Age, it held the most prominent settlement in Bohinj. In the Late Roman period, more precisely in the 4th century, the summit was reinforced with a stone-built fortification wall and its interior occasionally used as a refuge. The great Slovenian poet France Prešeren chose Ajdovski gradec as the site where the introduction to his epic The Baptism on the Savica (Krst ori Savici in Slovenian), considered a Slovenian national epic, took place.



Swiss geologist Adolf von Morlot visited Bohinj in 1849, which included a climb to Ajdovski gradec. He explored the site and made a geodetic measurement of the features and fortification walls.

Permanent exhibition Bohinj through the archaeological periods

Author and project manager: dr. Veronika Pflaum | Exhibition design: Ariana Furlan Prijon | Graphic design: Oskar Slabe | Lighting design: Marjan Visković | Exhibition equipment: Mizarstvo, Mitja Burja, s. p. | Panel printing: Naplis Bernik, Aleš Bernik, s. p. | Slovenian copyedition Judita Babnik | English translation: Andreja Maver | Exhibits kept in: Museum of Gorenjska and Gornjesavski muzej Jesenice. National Museum of Slovenia (replicas) | Exhibit conservation and restoration: Zdenka Kramar | Photographs and other graphics: Museum of Gorenjska (photo Gašper Peternel, dr. Veronika Pflaum and Drago Holynski Boštjan Gunčar). National Museum of Slovenia (photo Tomaž Lauko and Ivan Kotar, Rudolf Berce, Franc Lampe, archives) and Gornjesavski muzej Jesenice (photo Slavko Smolej), Institute for the Protection of Cultural Heritage of Slovenia, Regional Office Kranj (photo dr. Milan Sagadin), Slovenian Environment Agency, Melita Bubek, Jelena Justin, mag, Miran Pflaum, http://w commons.wikimedia.org/wiki/File:Ernst_Windisch-Grätz_(1827–1918).jpg, https://www.dlib.si/?URN-UR AZEOIX6S, Walter Śmid, Altslowenische Gräber Krains, Carniola I, 1908, 17-26, Abb. 1, Taf. III: 9, Biba Teržan (ur.), Depojske in posamezne k rene in bronaste dobe na Slovenskem, Katalogi in monografije 29 (1995), T. 23: 146 | Maps and lida GeoPodobe | Transcription of the funerary inscription and its translation into Slovenian and English: dr. Marjeta Šašel Kos (*The Roman* Inscriptions in the National Museum of Slovenia, Situla 35 (1997), 299-301) | Other collaborators: dr. Jože Dežman, mag. Barbara Kalan, Mateja Likozar, Sandra Dimitrijević, Anja Poštrak | Exhibition made possible with funding from: Ministry of Culture of the Republic of Slovenia. Municipality of Bohinj | Museum of Gorenjska, for it mag. Marjana Žibert, 2017





BOHINJ **THROUGH THE** ARCHAEOLOGICAL PERIODS



